THE SOUTHERN HUNTER

Southland Branch NZDA Newsletter September 21



Winning Other Wild life Photo 2021 John Delury Branch email is: enquiries@southlanddeerstalkers.org.nz News Letter douglasgordon@xtra.co.nz

Branch website http://www.southlanddeerstalkers.org.nz/

Monthly Meeting

Due to Covid restrictions it has been decided that there will be no Branch meeting this month.

FACEBOOK:

HAS MOVED WITH THE TIMES AND NOW HAS ITS VERY OWN FACEBOOK PAGE FOR THOSE OF YOU WHO ARE ON FACEBOOK, CHECK IT OUT, YOU WILL FIND HELPFUL INFO ON THERE AND IT WILL HOPEFULLY ENCOURAGE NEW MEMBERSHIP AND CLUB INTERACTION. WE ENCOURAGE ALL MEMBERS TO CONTRIBUTE TO IT

NEW MEMBERS

New Members please welcome them

Club Hunts

All hunts for Southland Branch NZDA Members (with full NZDA membership) as Public liability Insurance required).

Office Bearers

Club Office Bearers

President: S McKelvie 027 635 0490 Vice President: T Caldwell

Secretary A Nesbit : Treasurer T Mead

Magazine Editor: D. Gordon 216 6383 Immediate past President

Membership A Nesbit Huts N Miller

Executive: W Ashmore, N Dawson, E Garrick, D Howden, J. McCallum,

L Payne, R. Phillips.

Sub Committees

Hall Luke Payne

Young Hunts Nathan Dawson – (Need to confirm this)

AGM Shaun McKelvie & Andy Nesbit Trophies Tony Caudwell & Luke Payne

Pistol Range Doug Gordon Rifle Range Andy Nesbit

DOC Liaison Ray Phillips & Shaun McKelvie
Library Shaun McKelvie & Tom Mead
Club Hunts Shaun McKelvie & Tom Mead
Guest Speaker Shaun McKelvie & Andy Nesbit

Photo Competition Doug Gordon

Social Media Erin Garrick, Tony Caudwell & Shaun McKelvie

Wanted

Stories, ads, letters to the editor, or whatever for the newsletter, send to or contact the editor. Guest Speaker's needed, Ideas wanted, who do you

want, and names needed, suggestions to Executive.



Presidents Report September

Well not much to report this month as most of it had been level 4 lock down and my guess is level 3 for a while yet. I take my hat off to ask the essential workers keeping everything

ticking it's so much more difficult to achieve what we would in a normal day with all the red tape to get through with Covid.

Keep up the great work everyone. For those who've been such at home thanks for doing your part to, I'm sure there had been plenty of odd jobs that have been caught up on and many future trips planned.

Unfortunately we had to postpone the Invercargill Hunting and Fishing evening but we are planning to run this once we are able and with a bit more time up our sleeves it's looking to be an even better event.

Hopefully by the time this reaches you well be at level 2 and able to get back out in the hills as we are all used to. It's my understanding that all forestry companies will stay closed until at least level 2 Doc land is open in level 3 for day trips with no use of motorized access for more info please check the Covid web site.

Hopefully will be able to have a meeting this month we will keep you updated. Cheers Shaun



Editorial

How things change in a few weeks, we are back in lockdown with covid, hopefully not for too much longer down in the South Island. It will have affected us all, some as always more than others. We need to all play our part and do as instructed to stop the spread. One mistake and it can be a mess with this virus.

Now to make matters worse we have a stabbing in Auckland by a person who claims allegiance to ISIS. It appears poorly drafted, rushed laws prevented the Police from securing him to prevent harm and or getting him out of the country. They have had a lot of staff that could have been better employed elsewhere tied up looking after him. Unfortunately it gives some a chance to push their agenda's at a time of sorrow. What other reason can the media have for initially showing a social media photo of this person, with face fudged so one can't get a look at him, holding an air rifle?

I wish all injured a good and speedy recovery. Also spare a thought for the Policeman who had to do their job and shoot.

I am afraid we are going to have to as a Nation learn to live with both problems. The effects of which will not go away. When we move back to having more open borders with covid controlled by vaccine and improved treatment of the affected. Both will get better think back to Aids (if old enough) and the fear it generated. Treatments have improved out of sight for that.

How will one feel when staying in a Doc hut with other parties, one of who is a persistent cougher? Being around people with colds in confined space was never good but now? Should people require being vaccinated and a clear test before using such shared facilities? Should bookings get a complete refund if cancelled for health reasons at zero notice? One backpackers has mandated vaccination for all guests. Spare a thought for those with chronic hay fever!

There are lots of questions, and heaps of discussion needed as we sort our way into the future, the discussion needs to be constructive and inclusive not divisive.

Doug Gordon

Sponsors

Southland Branch would like to thank its regular sponsors and recommend them to its members.







Southland Branch Polo Shirts



The following are in stock and available for purchase @ \$35 each

5 x Medium

5 x Large

5 x Xtra Large to arrange payment

5 x XXL

Available at Branch Meeting or by emailing enquiries@southlanddeerstalkers.org.nz

Subject line Polo Tee Shirts

Payment prior to delivery by online banking to the Branch Account 06-0925-0270758-000 with details of *your name Polo Shirt and Size*. (If unable to do online banking contact Tom 0278471882) First in best dressed

Freeze Dri



Purchase Back Country Cuisine freeze-dri meals direct at special prices, email Tony on info@bcfoods.co.nz to order or find out more information.



For sale.

Howa 1500, .308win

Hogue stock

Nikko nighteater scope 3-9x42 DPT suppressor

1 x new box of fusion 150g

38 x random loads

\$1000

Must have current firearms license.

Ph Dave, 02041682259

Can arrange viewing after lock down, obviously

JOKES FOR THE MONTH

Will Rogers, who died in a 1935 plane crash in Alaska with bush pilot Wiley Post, was one of the greatest political country/cowboy sages this country has ever known.

Some of his sayings:

- 1. Never slap a man who's chewing tobacco.
- 2. Never kick a cow chip on a hot day.
- **3.** There are two theories to arguing with a woman. Neither works.
- 4. Never miss a good chance to shut up.
- **5.** Always drink upstream from the herd.
- **6.** If you find yourself in a hole, stop digging.
- 7. The quickest way to double your money is to fold it and put it back into your pocket
- 8. There are three kinds of men: The ones that learn by reading. The few who learn by observation The rest of them have to pee on the electric fence and find out for themselves.
- 9. Good judgment comes from experience, and a lot of that comes from bad judgment.
- 10. If you're riding' ahead of the herd, take a look back every now and then to make sure it's still there.
- 11. Lettin' the cat outta the bag is a whole lot easier'n puttin' it back.
- 12. After eating an entire bull, a mountain lion felt so good he started roaring. He kept it up until a hunter came along and shot him.

The moral: When you're full of bull, keep your mouth shut

AS A KID, I USED TO WATCH THE WIZARD OF OZ AND WONDER HOW SOMEONE COULD TALK IF THEY DIDN'T HAVE A BRAIN. THEN I GOT SOCIAL MEDIA.

Invercargill Rifle Club Cobb Road Rifle Range

As honorary members of the Invercargill Rifle Club, Southland Branch members now have the opportunity to use the Cobb Road Range for sighting in of rifles and also participating in programmed Invercargill Rifle club events.

You will need to bring

Firearms Licence and Deerstalkers membership card.

Ear and eye protection

Target capable of being stapled to the target frame

Rifle (bolt out) + ammo - Up to and including .308/762 calibre

Bipod or other front support and rear support.

The range will be operated by a designated Rang Officer who will make themselves known at the range.

General format will be

Allocation of target frame

Validation of rifle being able to hit target at 100m

Shooting 200m and beyond after validation

Dates: The range is not for casual use but is available for use on the following dates:

If you are interested in attending and for further details please first contact

Andy Nesbit 021 917 808

Shaun McKelvie 027 635 0490

DUSKY SOUND MOOSE 1972

The Cessna 206 float plane ground monotonously on and the bank of cloud that had barred our way through Centre Pass, to Manapouri, finally slipped below the engine cowl. However our pilot still didn't relax; urgent murmurings into his microphone were being answered by equally urgent but, to me, unintelligible static from our companion aircraft. Something was definitely up!

He had been almost lifting the Cessna physically as we flew up the Seaforth River, at the close of our fortnight, looking for the elusive remnants of the New Zealand Moose herd, in the area around Dusky Sound on the South West coast of the South island of New Zealand.

Colin James, who had accompanied me on the jaunt, was still perfectly relaxed through all this. He had been too busy looking for and identifying the places we had been in the preceding two weeks, to notice the tension in our pilot. "Gair Loch" he shouted, leaning back towards me, finger stabbing downwards towards a patch of water in the green tangled mass of bush below.

"What's wrong? You don't look too good" said Colin.

I just pointed to the fuel gauge in the dash of the Cessna. I had just sorted it out from the jumble of other instruments on the board and wished I hadn't. The needle was firmly fixed on "E" – Empty!

It takes a bit to shake Colin, an experienced bushman, with a reputation for good judgement, which had made him the top advisor to the NZ Police on Search and Rescue around our area, but that shook him. He recovered enough to mutter something about "plenty in the other tank", only to be informed, by a very agitated pilot, that the "other tank" was emptied on the way in to pick us up.

The situation we were in was due to that eternal enemy of the stalker and climber in New Zealand high country – the weather.

Five days of perfect weather in the latter part of our stay at Dusky Sound, had given way to a typical Fiordland day when we were due to leave. Rain born on the Nor-West winds rolled in off the Tasman Sea and that, along with the fog had stopped any chance of flying at the appointed time.

The following day proved little better, until late in the afternoon, when the rain abated and the mists lifted on a slight Sou-West change. Almost at the same moment as the fog disappeared back towards the sea, passed islands and coves named by Captain Cook, on his voyages to this place, the blue and white Cessna arrived.

A scramble of gear to the beach at Supper Cove hut, followed by shouted farewells, to those left behind to carry on with the search, had left us breathless. It had been pleasant to sit back and watch the rugged terrain, laced with swamps and mud slip under the wings and reflect on this trip, which begun in its planning many months before - now it looked like ending in disaster.

My initial interest in Dusky Sound and the New Zealand moose herd, had begun some years before this seemingly ill-fated flight. I think that dank corner of New Zealand, known as "Fiordland" holds a fascination for all New Zealand hunters.

Once visited, it draws then back, time and time again, despite rain, fog and insects; so it had been for me. The thought of a few moose, hanging on in an unknown creek, or living in a hidden swamp, appealed to me, so when the chance came to join the Forest Service survey of the "Moose Area", I jumped at it.

The Forest Service had been commissioned to do the survey following a newspaper report of a professional venison hunter shooting a Moose in one of the creeks leading into Dusky Sound. Much public comment was generated by this report and the Fiordland National Park Board, after suggestions from the NZDA banned the shooting of moose. (Prior to that no mention of moose was made on the hunting permits for the area, so it was legal to shoot them).

The survey was under the leadership of Ken Tustin*, a scientist with the Forest and Range Experiment Station based outside of Christchurch, Ken had had experience with moose in Canada whilst studying there. He proved to be an ideal leader, for what was to be a monumental task. Keen, efficient and irrepressibly cheerful, he tackled the task of putting six to ten men into one of the remotest areas of Australasia for a period of fourteen weeks, with the thoroughness of a scientist and the keenness and forethought of a first class hunter/bushman.

Ken's initial effort was to gather information on the history of the herd. This uncovered some most interesting facts and it became obvious that there had been much more contact between people and the animal than was generally recognised.

The first liberation had been in the Hokitika Valley, on the West Coast near the town of the same name, this liberation of two bulls and a cow failed.

The second liberation was at Supper Cove, Dusky Sound in1910. The ten animals, four bulls and six cows, originated from Saskatchewan Canada. They appeared to successfully colonize the Seaforth River and several creeks leading into the Supper Cove and Wet Jacket Arm areas of Dusky Sound.

*Ken Tustin wrote one of the definitive studies on Tahr in NZ, then pursued a career as a helicopter pilot. He has spent many years continuing the search for moose, placing cameras in the area and spending weeks looking for sign.

Following a Government report of 1921, licences were issued for the legal hunting of Bull Moose in 1923. At this time the animals appeared to be building up in numbers satisfactorily, although they never reached large numbers.

The moose of Dusky proved to be an elusive target for the hunters of the time, it was not until 1929 that a bull was taken legally. This bull was shot by E.J. Herrick, on a clearing in the Seaforth River, now known as "Herrick's Clearing". Herrick is the only man known to have taken two moose from the New Zealand herd, his second bull was shot in 1934, in a creek, also bearing his name, which falls into Wet Jacket Arm.

Moose had been photographed prior to Herrick's securing one, by Les Mirwell and Jack Templeton, when they photographed two bulls on a sand bar in the Seaforth around the Loch Marie area in 1929. IT was though that Herrick's bull may have been one of these. Robin Francis-Smith also secured photos. This time of a cow browsing in Herrick's creek during the second of his three visits in 1950, 51 and 52. He also shot a cow on his 1952 trip.

During1952/53 Francis-Smith was accompanied by Percy Lyes and Max Curtis, both well-known hunters of that time. Lyes, who already had the New Zealand record for length for Red Stag, took the third bull shot legally in New Zealand. This also fell in Herrick's Creek.

Ken's research however, showed that many more than these had been taken. As he explained around various camp fires, during the previous fortnight, the history of the herd is wrapped in rumour and tales of "Someone who knew someone else, who saw one once". Obviously many of the leads proved worthless, but some had substance and from these he ascertained that the herd had spread to islands, coves and valleys far from the original site of liberation.

Resolution Island, Cascade Cove, Fanny Bay, Shark Cove, Acheron Passage, Nine-Fathom Passage, Oke Island and many other place names flitted into our camp side discussions, as we talked about these fascinating and elusive animals.

The search rapidly became a history lesson for all those involved in expedition, as we visited these places and many others named by Captain Cook and his men, during their time at Dusky. The site from which Cook observed the transit of Venus was located and the stumps of trees cleared for this observation and to repair his ship, could still be seen.

Other evidence of long dead settlers can still be found at other sites.

Crumbling stone foundations at Dougherty's Beach are all that is left to testify to this man's struggle to live, whilst mining at Shark Cove. Although the mine is supposed to be still locatable. I did not look for it.

One can only wonder why he chose to live and work at sites some miles apart, his only transport being a row boat. Could it have been gold in the creek behind his cabin that kept him there year after year?

Richard Henry struggled, single handed, for years collecting flightless birds, Kiwis and Kakapo, taking them to Resolution Island, where he hoped they would escape the attentions of the stoats and rats, that invaded the area after the turn of the century. He failed and left over ten years of work behind, when he found traces of birds killed by stoats that had floated across Acheron Passage to Resolution. The story of "too little, too late" is one that often occurs in the aid given to New Zealand's unique animal life – both native and introduced.

Often it was the historical interest of the area that provided the only incentive to keep us going day after day, through thigh deep mud, and usually continuous rain. It became normal, during fly camps, to wake up damp, spend all day soaking and go to bed wet, looking forward to waking up to only damp, in the morning.

The search had been in progress for some two weeks before Colin and I joined it. During this time it had been concentrated on the Wet Jacket Arm area, including Herrick's Creek. This area had been picked for the first period, because most of the sightings investigated pointed towards this area being the most likely in which to locate a moose.

Herrick's Creek seems to have several features which make it attractive to moose.

Firstly there are extensive areas of seral vegetation – 'The Greens' as they are known by experienced hunters in Fiordland. These patches provide much favoured browse vegetation for both moose and red deer. They are readily recognised by their light green colouration, which stands out against the dark bulk of the bush. (This fact should be remembered by anyone contemplating a Wapiti or Red Deer trip into the Fiordland area).

Secondly, Herrick's Creek flows through a small lake, several reports mentioned seeing signs in or around this lake. It seems that, the known habit of water feeding on aquatic plants, common in their native Canada, leads New Zealand moose to frequent this lake in search of similar aquatic weeds.

The third factor, which may not be so obvious, is that Herrick's Creek and Moose Creek, which flows to the Seaforth River, form a route, by way of a low bush saddle, between the two catchments of Wet Jacket and Supper Cove. It seems likely that the shy moose, when disturbed may slip away, unseen, completely out of the area being hunted and take up residence in a completely new catchment. Ample evidence of their ability to away, without being seen or heard was forthcoming later in the expedition, when a moose, probably a cow, played hide and seek, in a confined area for several days, despite the attentions of several expert bush hunters.

Unfortunately the results of fourteen days of intensive work had shown that theories worked out on maps, in the comfort of civilization are not binding on moose in the wild. The faces of the party that greeted our arrival at Supper Cove, told us of their lack of success, as well as the rigours that we were to experience.

Whenever I get to new country, I can't wait to get out and have a look about and so it proved on this occasion. Neither Colin nor I were content to wait for the next morning to start as Ken suggested. We decided to fill the day with a jaunt into a small creek immediately behind the Supper Cove Base hut.

This sortie quickly highlighted the difficulty of the task ahead. The bush, like everyone's idea of a tropical jungle, hangs in vines, moss and fungi, whilst the floor slops underfoot. The difficulties of tracking and sighting a small population of moose were made even worse by ever present red deer moving along in front of us.

Excitement and enthusiasm proved an inefficient raincoat the next morning, during the three hour ride in our three metre aluminium outboard. Typical inch-an-hour rain kept the sea flat, but soaked us and our gear, until at one stage we contemplated having to bail the collected water from the boat. Our destination being Sportsman's Cove on Cooper Island. One of a series of supply dumps, previously provisioned by fishing boat.

On arrival at Sportsman's, we set about making ourselves comfortable (!), a tent was quickly erected beneath a plastic fly left by the provisioning party weeks before.

Wood was collected for cooking and drying fires, here the knowledge of which native timbers burn wet and green were of prime importance. Rata and Broadleaf were sorted and stacked for these features.

Once our camp was pronounced suitable by Ken, who accompanied Colin and I during this period, we set about the task of catching and preparing our first truly, 'Dusky Sound' meal, ten short minutes fishing supplied six or seven large Blue Cod and several six or seven kilo Groper. A belly bulging with freshly poached Groper fillets does wonders for one's idea of paradise, even when crawling into a wet sleeping bag!

The next five days were spent in a fairly leisurely survey of Cooper Island, the small islands around the area and the faces of the mainland adjoining Acheron Passage and Dusky Sound proper.

Several times 'sign' was found, but each time it was discarded as possibly caused by something other than a moose. We wanted irrefutable evidence, fresh high, (over two metres), browse, footprints over 110 mms long, or something similar. Later much of this sign was reappraised, when fresh sign was found, and it was felt to be legitimate evidence left from previous seasons. Due to the nature of the Dusky area the chances of stumbling on a moose in the open is unlikely, most of our time was spent looking for signs that an animal was frequenting an area. It was then hoped that by saturating the area with hunters a sighting would be made.

On our return from Sportsman's to Supper Cove base, we were confronted by a hastily scribbled note, saying that the others, who had travelled up the Seaforth River, had found what they believed to be good sign in the vicinity of the Loch Marie hut. The decision was unanimous – Loch Marie for us!

The walk from Supper Cove to Loch Marie is a pleasant stroll along a track built in 1903. During this period of exceptional Government interest in the New Zealand back country, many such tracks were installed, the Supper Cove / Lake Manapouri track being one of the most ambitious. The difficulties of terrain and weather proved too much for even that tough era, the forming of the track was eventually abandoned several miles short of its ultimate destination.

One can but wonder today at the human effort expended in forcing a way miles up the Seaforth, over bluffs and through swamps, without the benefit of machinery, other than picks, shovels and wheel barrows.

The walk to Loch Marie took us into the heart of the Dusky deer population. To sight thirty deer in a couple of hours walk was not uncommon and the sight of deer grazing on the river flats around the Loch Marie hut became common place.

Obviously any young moose, newly weaned and of a similar size to an adult red der is in for a hard time gathering food in competition with these animals. The Red Deer must pose the single greatest threat to the survival of moose and probably their more aggressive colonization and rapid build-up were responsible for the continually low moose population.

The sign that had sent us poste-haste to Loch Marie was a shovel full of large droppings found on the flats some distance up the Seaforth from the hut. These flats and other areas in the Seaforth proved productive of sign.

Before the end of the expedition high browse was located in the upper and lower Seaforth, and two creeks leading into the upper part of the catchment. Colin and I found an indistinct set of hoof prints in another catchment, the Roa, these prints were old and washed by the rain but appeared much too large for those of a red deer. Additionally a set of fresh prints showed the existence of an animal near the mouth of the Seaforth at Supper Cove.

Loch Marie is blessed with the highest population of sand-flies I know of, this is an area where the wearing of insect repellent becomes second nature. To stop for more than a few seconds means that you are descended upon by a black cloud of blood sucking flies. Any venture beyond the confines of the hut commits you to the ritualistic application of neat dimethylthalate and the call of nature is accompanied by prolonged blasts on an aerosol bug-bomb.

Having spent several days in the area, Ken decided that he needed a 'Holiday' and felt that that a few days above the bush line at a lake, which he had visited years before on another survey, was called for. His description of a few hours climb decided me that I would carry on fighting Sand-flies at a lower level. Hours of panting along in his wake, on relatively flat walks had shown me that his physical capabilities were far in excess of mine.

(Some weeks later I met Ken in Te Anau, as I was preparing for a Wapiti hunt in the Worsely River, he had walked out from Supper Cove to Lake Manapouri in a single twelve hour burst, normally this is considered a four day tramp.)

Ken's departure allowed Colin and myself to continue a systematic search of the lower Seaforth, below Loch Marie. Working alternatively from the Loch Marie hut, the Supper Cove base and a fly camp half way between, we did a detailed search of the bush and swamps bordering the river.

A search of the true left bank failed to uncover any sign of a bull reportedly observed there the previous year by another NZDA party, but it did uncover the existence of a large, previously unknown clearing. Just the sort of place where a moose could happily exist while people walk past only a few hundred metres away on the other side of a normally unfordable river.

Red deer were still numerous throughout this area, despite the attentions of Russell Dawson, a well-known professional hunter from Te Anau, their sign being so thick in places as to make ground tracking of individual animals impossible. Russell's feats of shooting and carrying continually amazed me, he was the only man I knew of who could confidently shoot five deer from a mob in dense bush, with as many shots from a bolt action .243. Shooting in this area was however the easy part, once the deer is grounded the back breaking task of recovery begins. To move deer carcases over rough terrain, single handed day after day, with no mechanical aids, requires a pretty tough sort of character.

Since the By-Laws of the National Park outlaw the use of refrigerated coolers in the park, the business of meat hunting becomes a game of chance. A plane load of carcases have to be assembled at a pickup point as quickly as possible, then the plane is ordered by radio and the race between weather, plane and purification begins – often the later wins.

Late one evening as we prepared a meal on a small fire built into the water table beside the Seaforth track, Colin remarked that we had better move down rived the next day as we were nearing the date of our pickup.

So our adventure at Dusky Sound was to draw to a close, but the opening scenes of the flight back to Te Anau were still to come.

If anything, the bleak outlook of our flight looked even bleaker, as we levelled off over Centre Pass, now completely hidden in dense cloud. The cloud extended unbroken as far to the East as we could see.

"A hole, I need a bloody hole to get down through. Keep looking for one and watch the other plane" our pilot commanded. Now almost beside himself as we zigzagged across the sky. He may have needed one, I desired one. If I had been a religious person no doubt I would have prayed for one. Whether or not praying helps, I don't know but a clatter of static from the radio, turned our attention to our companion aircraft diving into a gap in the cloud.

Seconds later we descended, power off through the layer of cloud to see Manapouri directly below, thirty odd kilometres from home.

As Te Anau appeared in the distance, a sense of relief relaxed all those in the Cessna. The pilot relaxed and announced his capability of being able to glide home from "about here".

There was no greeting circuits of the town this trip, just a long steady straight approach with minimum power until the hiss of water on the floats and twin plumes of spray behind the tail plane signified the end to my quest for the elusive New Zealand Moose!

FOOT NOTE:

The year after I spent my time in Dusky, Colin James and two of his mates returned to Supper Cove, (yes it gets to you)! They found positive sign, clear, fresh hoof prints of a moose – probably a cow, at the mouth of the Henry Burn (Moose Creek), plus fresh high browse

I am indebted to Colin and Eddie Clark, who were kind enough to give me photos of this evidence.

The NZDA also mounted a further survey of the Seaforth area but unfortunately no further evidence of moose was found as far as I know.

Ken Tustin has continued to search, but has never managed a positive sighting, even though he has had several game cameras operating.

The mystery, myth, legend remains.

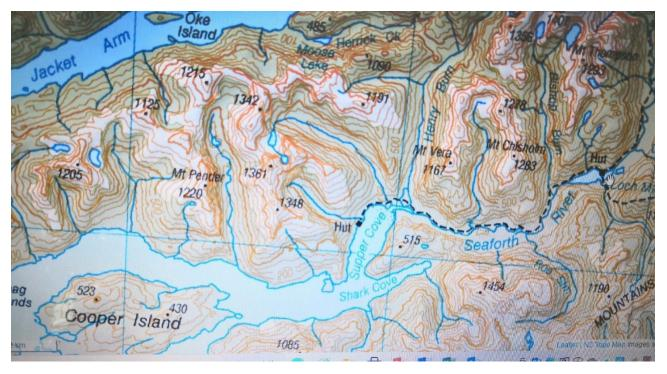
John Berry 2019




Herrick's Clearing Seaforth River



Float Plane at Supper Cove




Map of Dusky and Seaforth




Loch Marie Hut




Sportsman's Cove and Cooper Island



Clearings in the Lower Seaforth



Seaforth Track near Roa Creek heading to Loch Marie



High (Moose?) Browse



Moose prints at the mouth of the Henry Burn

Rifle Sighting In At Invercargill Pistol Club

With the start of daylight saving the Invercargill pistol Club range will be again available. To Financial Members for the sighting in of Rifles on Wednesday nights from 5.30 pm finishing 7pm. At the cost of \$10 per person. Ear & Eye protection required Please Note with the changes to the Law NO Semi Automatics allowed. (Other than .22R)

To use this facility you MUST contact the roistered person in charge no later t previous Sunday night.	han th
6 th October Doug Gordon 03 216 6383/ 027 637 2206	
13 th October Andy Nesibit 021 917 808	
27 th October Nathan Dawson 027 235 8063	
3 RD November Tom Mead 027 847 1882	
(P Name and control to Name	

Wapiti Lodge, Thicket Burn Hut & Red Stag Lodge Mayora



Bookings to Neville & Carol Miller Phone (03)216 8654 cell 021 08219528 email nandc43@gmail.com or 43 Bain St Invercargill

Please Note the Red Stag Lodge is on Doc land a hunting permit is required to have firearms at the site. Deposits for any bookings to be Received within seven days or bookings will be cancelled.

Wapiti Lodge Xmas ballot

Applications for this period must be in writing and inbetween 15th to 30th

September to Neville & Carol Miller

Members only, Period of hire 7 days

Starts 17th December runs to 28th January. Changeover is on Fridays



Qualified Electrician

Qualified Refrigeration Engineer

Heatpump Specialist - supply, install (all brands)
and maintenance

Thermal Imaging



Nathan Dawson 027 235 8063

dawsonelectrical55@gmail.com

Makarewa | Invercargill



